
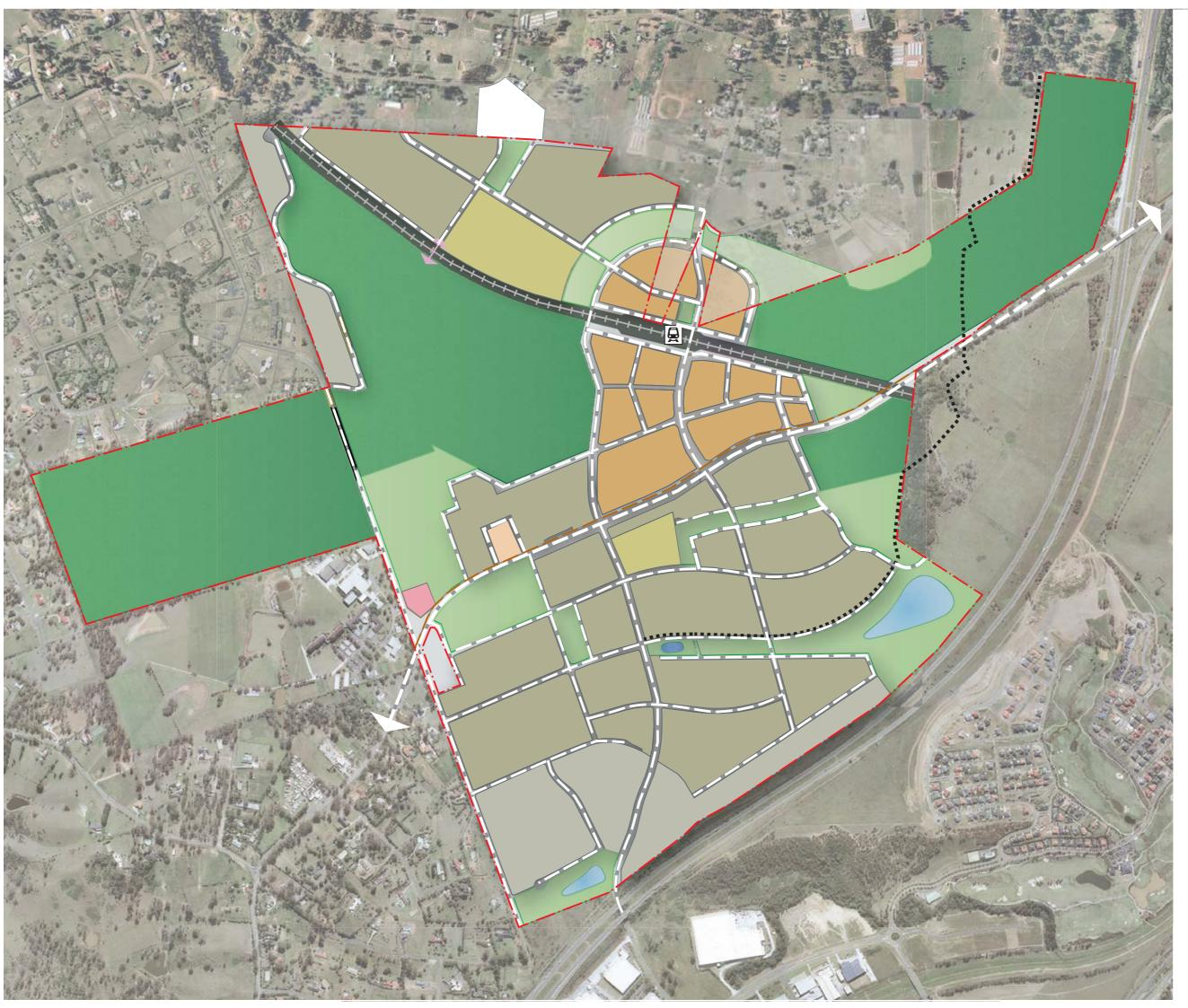


# Site Boundary 10m APZ 16m APZ 40m APZ 43m-50m APZ

50m APZ

Dwg Name: Bushfire Asset Protection Zones Date: November 2021






# KEY

-

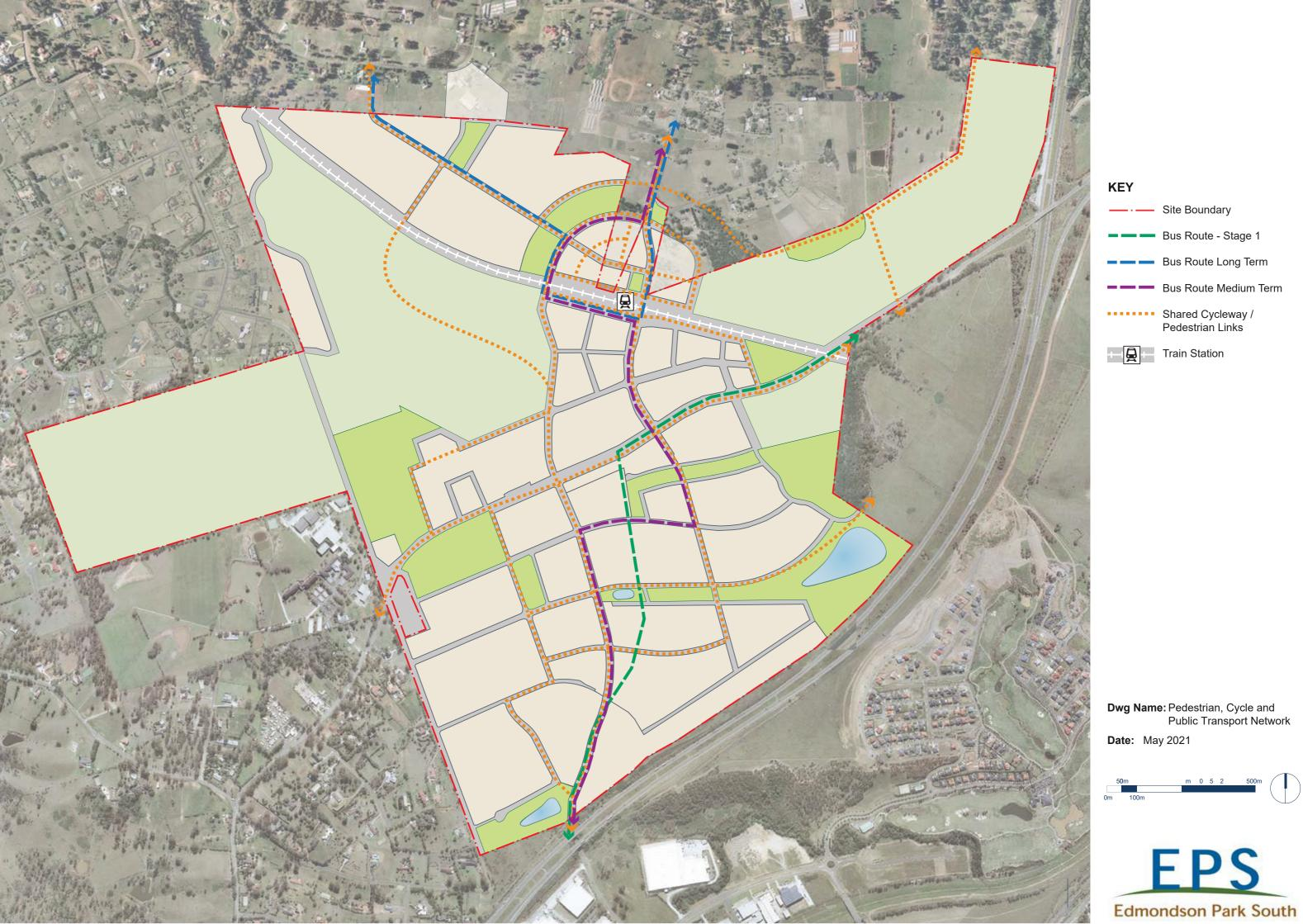
	Site Boundary
	L.G.A. Boundary
	General Residential
	Environmental Living
	Mixed Use Town Centre
	Public Open Space
	Regional Park
	Heritage Precinct
	Substation
<del></del>	TCA Rail Corridor
A	Train Station
	Schools
	Pedestrian Link over TC/ Corridor
	Ornamental Pond
	OSD Basin
	Sewer Line
	Road Links
	Former School Site

Dwg Name: Concept Plan (Mod 2)

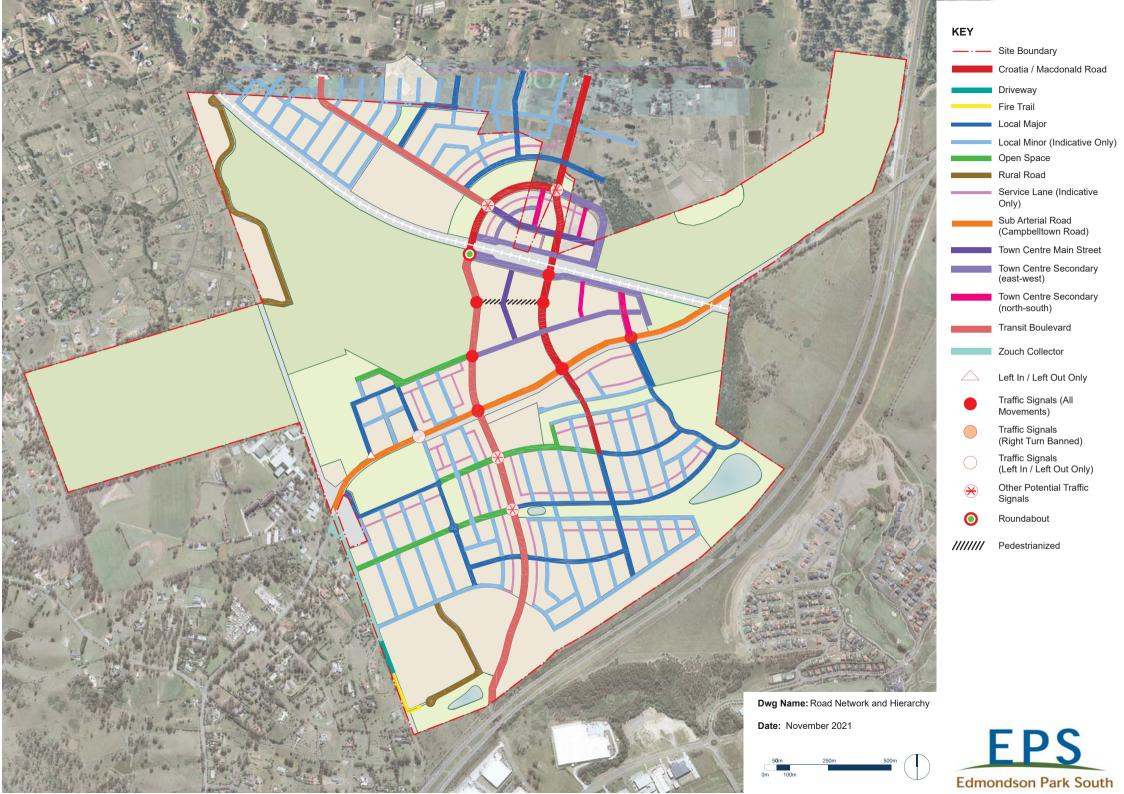
Date:May 2021

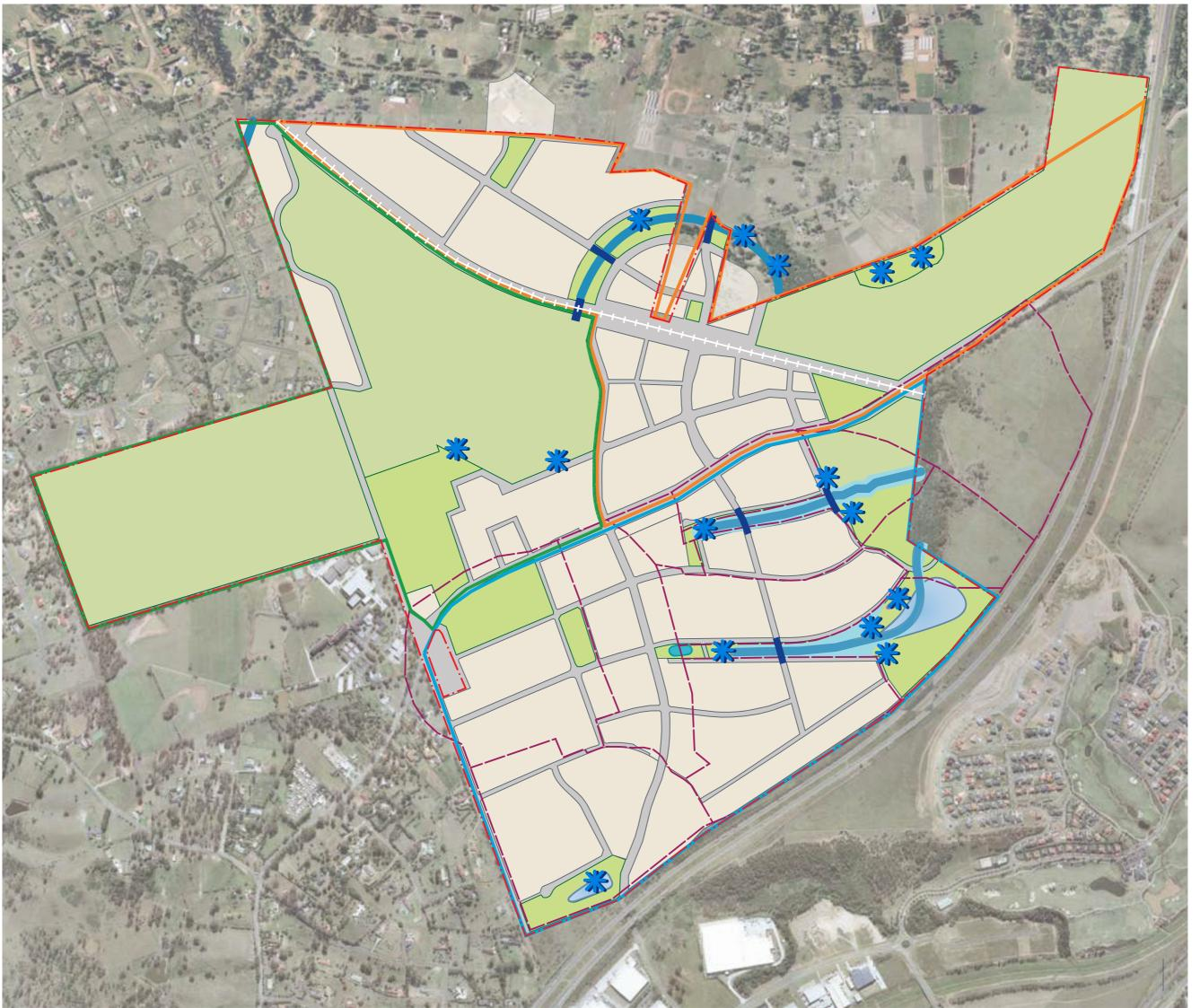






 Site Boundary
 Bus Route - Stage 1
 Bus Route Long Term
 Bus Route Medium Term
 Shared Cycleway / Pedestrian Links
Train Station





## KEY

Site Boundary
Catchment Boundary
Locality 1
Locality 2
Locality 3
Raingarden
Riparian Corridor
Detention Basin
Ornamental Pond
Culvert

### Dwg Name: Water Cycle Management Strategy Date: November 2021

